

### Academic Network Report Chair Professor Abbas Rajabifard

**Regional Institutes** 

ACADEMIC NETWORK

> International Research and Training Institutes

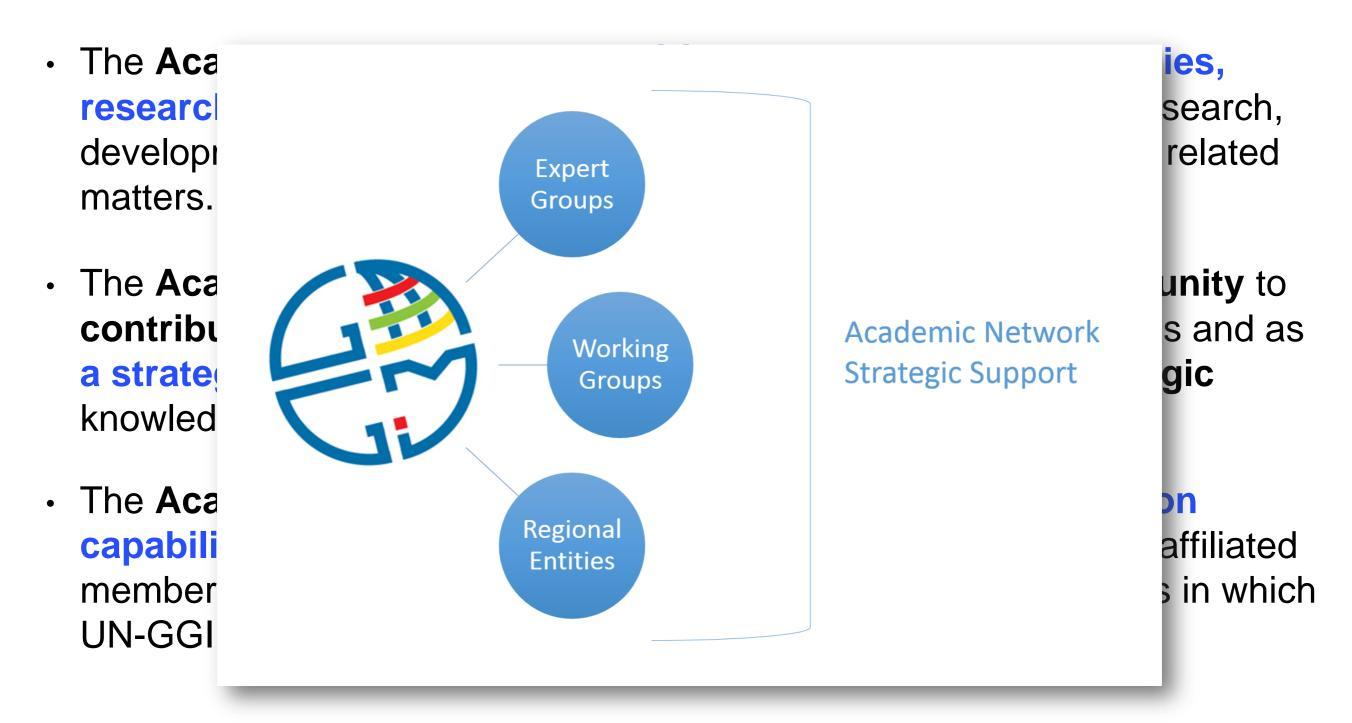
**National** 

UNGGIM 7<sup>th</sup> Committee of Expert Meeting, August 2017, NY



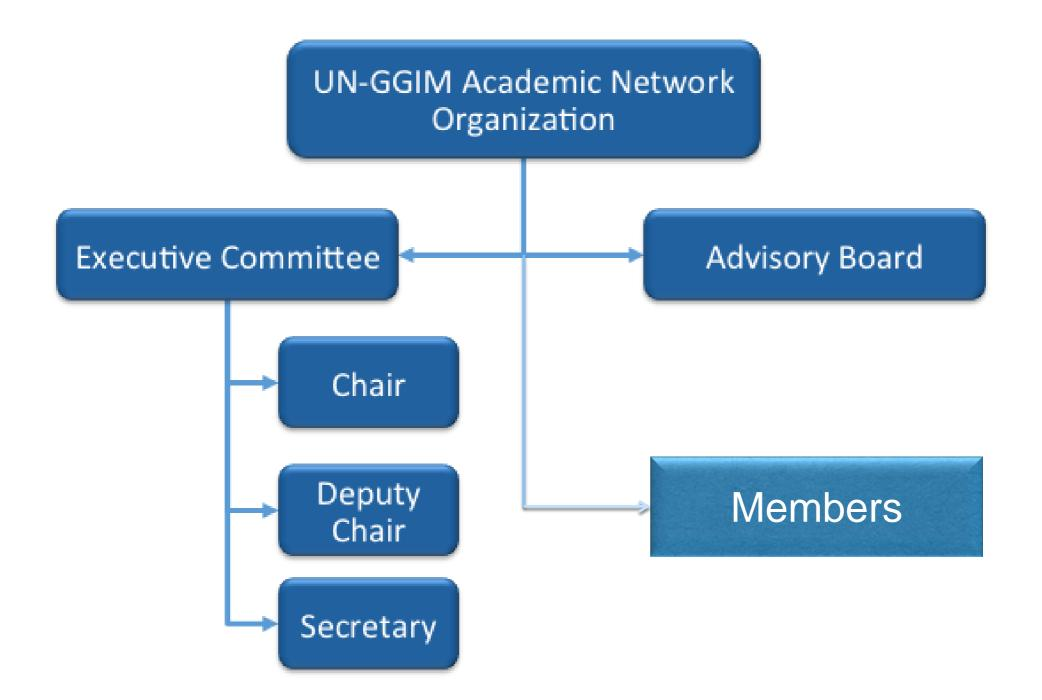
United Nations Initiative on Global Geospatial Information Management

## **Academic Network**





## **Academic Network Governance**







(Chair)



Prof. Maria Antonia Brovelli Politecnico di Milano (Italy) **Deputy Chair** 

(Deputy Chair)

(Secretary)



A/Prof. Daniel Paez University of Los Andes (Colombia) Secretary

**Advisory Board** 

Prof Huayi Wu, Wuhan University, China



- Prof Joep Crompvoets, KU Leuven, Belgium
  - Prof David Coleman, UNB, Canada
- Prof Harlan Onsrud, University of Maine, USA
  - Prof Menno-Jan Kraak, UT, Netherlands



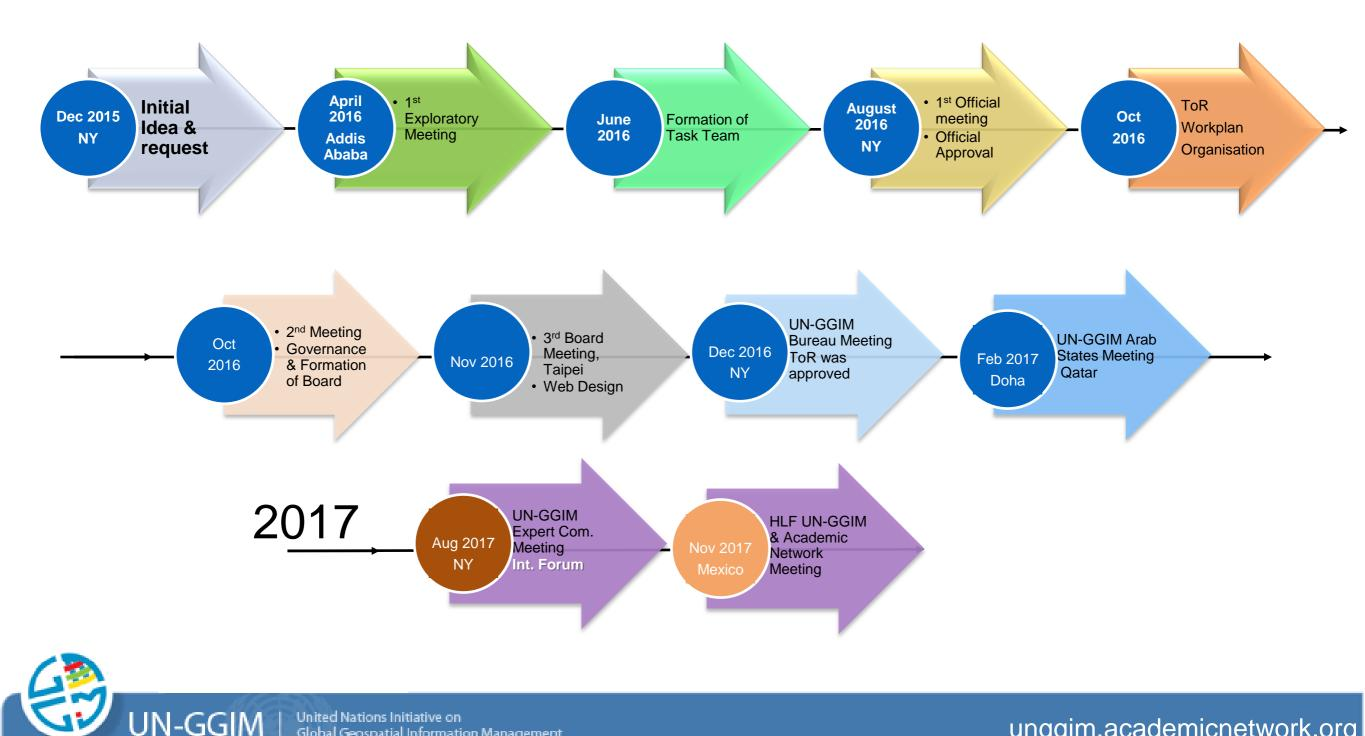
ACADEMIC NETWOR

- Prof Josef Strobl, University of Salzburg, Austria
  - Prof Jide Kufoniyi, Obafemi Awolowo Uni, Nigeria





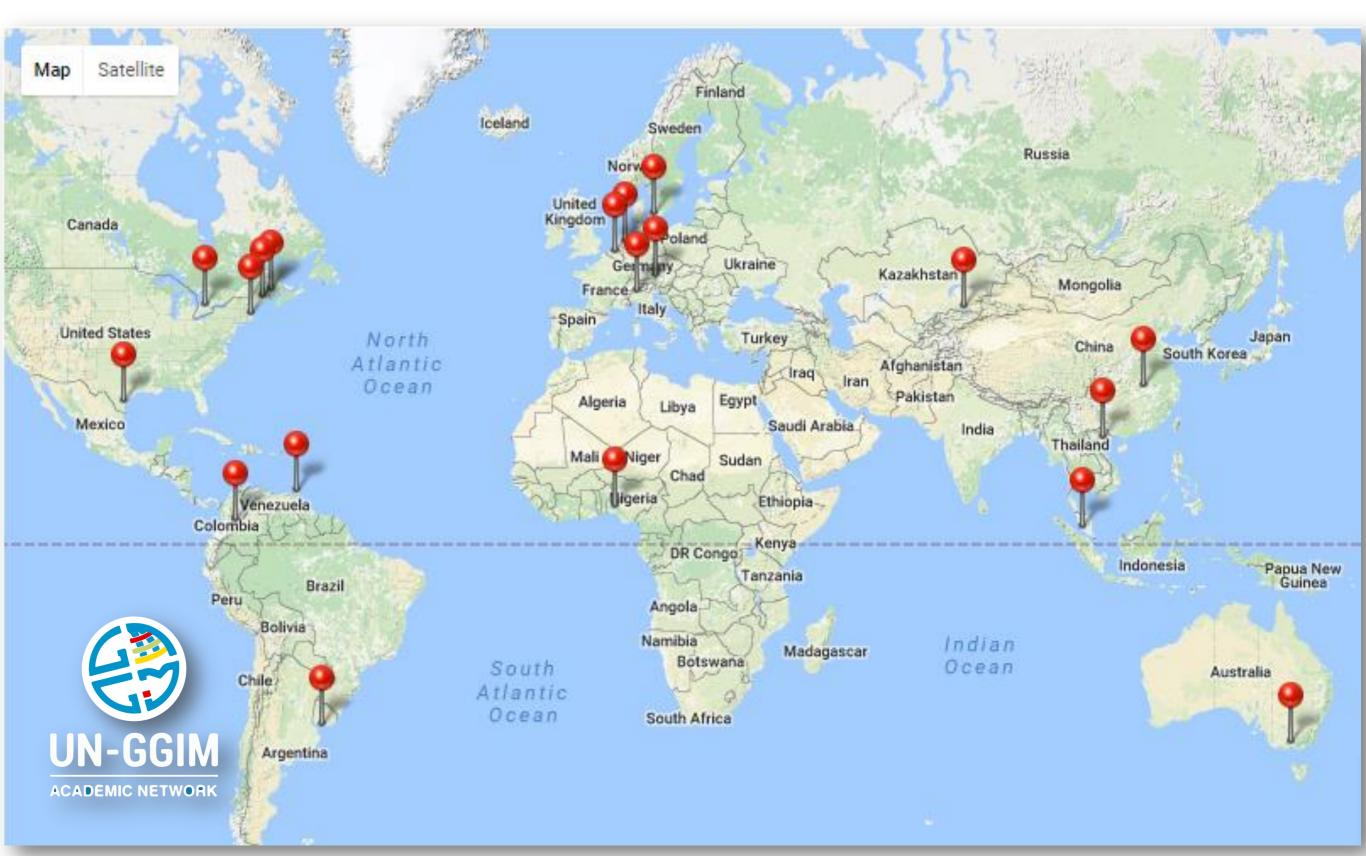
## **Major Activities and Steps**



United Nations Initiative on **Global Geospatial Information Management** 

ACADEMIC NETWORK

## **Current Members**



## Academic Network Website 4 Languages: English, French, Spanish, Arabic

← → C ↑ ① unggim.academicnetwork.org/#

<u></u> ↔ < : ☆ <



Support Global Geospatial Management with science and research

Home Background Governance Activities Documents - How to Join News Contact Us English -

## unggim.academicnetwork.org

### I. INSTITUTION INFORMATION

Although the Expression of Interest (EOI) MUST be submitted online, please first download the EOI <u>pdf</u> version to allow you to prepare your responses in advance. This will allow you to cut and paste text into the online form and will also provide a backup. (Note : This form must be completed in one sitting and cannot be saved)

Country <sup>3</sup>

INTREDCINY ACADEMIC INCRIMUMION OF DECEARCH CENTRE

to address key global challenges. <u>Terms of</u> Reference (TOR)

Search

**FOLLOW US** 

Q



United Nations Initiative on Global Geospatial Information Management

## Academic Network Workplan 2017-2018

To achieve the Academic Network's objectives, the workplan is focused on:

- Conducting a Forum in conjunction with the Seventh UN-GGIM Committee of Expert Meeting, August 2017, NY.
- In close collaboration with other UN-GGIM entities, Identify relevant items and opportunities for closer collaboration and contribution within the context of UN-GGIM work and Agenda
- Call and promote for membership and engagement via dedicated website.
- The current UN-GGIM WGs' workplans to identify the areas for support and input, and actively participating in their activities
- Explore the development of an infrastructure to facilitate SDG indicator and research registry
- Training and research programs, inventory of current capabilities, MOOCs, facilities, current projects, etc. relevant to UN-GGIM activities



## Seventh Session of the Committee of Experts on UN-GGIM Forum Secure Land Rights and Smart Cities - Making It Work for Sustainable







UN-GGIM Academic NetworkIN-EG-LAM

**UN-GGIM Geospatial Societies** 

UN-GGIM Private Sector Network

Monday, 31 July 2017

In collaboration with:

# **Forum:** Secure Land Rights and Smart Cities - Making it Work for Sustainable Development

Present the current status of land tenure and land rights and discuss, research and practice in smart cities; **Establish a dialogue** and exchange ideas around land rights and explore the relationships between that and smart cities to address the challenges and opportunities; To identify relevant challenges and opportunities for the development of effective strategies to secure land rights and smart cities and build and strengthen capability concerning geospatial information and, use, particularly in developing countries; To **develop** a **roadmap** that promotes the development of

policies, methods, standards and mechanisms to overcome the challenges and create a better linkage for smart cities for all;

**Develop a future work plan and research agenda** to assist UN-GGIM and member states to respond to the SDGs.



## **Major Outcomes and Take-away Message**





## **THANK YOU**

## unggim.academicnetwork.org



United Nations Initiative on Global Geospatial Information Management UNGGIM 7<sup>th</sup> Committee of Expert Meeting, August 2017